

(
•	North Sydney, NS - Closest Campground to Nifd. Ferry Arm of Gold Campground & Trailer Park Toll Free: 1-866-736-6516 • 902-736-6516 3 miles West of Nifd Ferry - Ex. 18 off 105 Trans Canada Hwy.	&	Route 1 (TCH), 1km West of Springdale Jct. Blue Canoe Family RV Park Ph: 709-673-2677
#	5 Doyles Station Road, Route 406 Grand Codroy RV/tent Camping Park Ph: 1-877-955-2520 Page 93 in 2019 NL Travel Guide	6#	Roberts Arm, Route 380, 23 km off TCH Crescent Lake RV Park Ph: 709-293-0299/2799 Page 182 in the 2019 NL Travel Guide
#5	Trout River, Route 431 Elephant Head RV Park Ph: 709-451-3147 or 638-1708 Page 95 in NL 2019 Travel Guide	#10	South Brook, Route 1 Kona Beach Park Ph: 709-657-2400
#3	Norris Point, Route 430 Gros Morne/Norris Point KOA Toll Free: 1-800-562-3441 Page 95 in NL 2019 Travel Guide	=	Twillingate, Route 340 Peyton's Woods RV Park, Campground & Cottages Ph: 709-884-2000/9388 Page 183 in NL 2019 Travel Guide
#4	Port aux Choix, Route 430-28 Ocean Side RV Park Ph: 709-861-3163/7785 Page 96 in NL 2019 Travel Guide	#12	Gander Route 330 Country Inn Trailer Park Toll Free 1-877-956-4005/709-256-4005 Page 184 in NL 2019 Travel Guide
#2	Walking distance from Labrador Straits Ferry, Route 430 St. Barbe RV Park Ph. 709-877-2515 & 456-7516 Page 96 in NL 2019 Travel Guide	#13	Route 1, 28 km East of Gander Square Pond Friends & Family RV Park Ph: 709-674-7566 Page 185 in NL 2019 Travel Guide
9#	Quirpon, Route 436 Viking RV Park Ph: 709-623-2425 or 2046 Closest RV Park to L'Anse aux Meadows Page 97 in NL 2019 Travel Guide	#14	Route 235 Princehaven Campground Ph: 1-709-462-2200 www.princehavencampground.com info@princehavencampground.com
L #	Howley, Route 401, 13km off TCH Howley RV Ph: 709-636-8330 or 635-5662	#15	Route 1, Exit 36 Bluefin Trailer Park Ph: 709-229-5500 www.bluefinrv.com Page 319 in NL 2019 Travel Guide

BEACH US ON THITTER AT GRAND CODROY CAMPGROUND@ALICEKEPING1

VISIT US ON FACEBOOK AT <mark>GPA</mark>

Wetland's Scenic Loop R V-TENT CAMPING PARK **Route 406 & 407** www.grandcodroy.com Owned and Operated by Downey's Camping Ltd. made available for you by 0 **Codroy Valley** Station Rd., 0 Local Radio Stations: 97.7 FM & Doyles

When Sunrays crown thy pine clad hills, And Summer spreads her hand, When silvern voices tune thy rills, We love thee smiling land, We love thee, we love thee We love thee, smiling land. When spreads thy cloak of shimm'ring white, At Winter's stern command, Thro' shortened day and starlit night, We love thee, frozen land, We love thee, we love thee, We love thee, frozen land. When blinding storm gusts fret thy shore, And wild waves lash thy strand, thro' sprindrift swirl and tempest roar, we love thee, wind-swept land, We love thee, we love thee, We love thee, wind-swept land. As loved our fathers, so we love, Where once they stood we stand, Their payer we raise to heav'n above, God guard thee, Newfoundland, God guard thee, God guard thee, God guard thee, Newfoundland.

Ode to A good ole' Newfoundland Sir Cavendish Boyle Psychiatrist

A Newfoundlander went to see a psychiatrist. When he got there, he said "I got a problem. Every time I goes to bed, I think there's somebody under it. I'm scared. I think I'm goin crazy." "Just put yourself in my hands for one year," said the psychiatrist. Come talk to me three times a week and we should be able to get rid of those fears. "Ow much da ya charge?" "Eighty dollars per visit" replied the doctor. "I'll think about it" said the Newfoundlander. Six months later, the doctor met the Newfie on the street. "Why didn't you ever come to see about those fears you were having?" asked the Dr. "Well, eighty bucks a visit three times a week for a year is a awful lot of money! A bartender cured me for \$10... I was so happy to have saved all that money, I went and bought me a new pickup!" "Is that so, & how, may I ask, did a bartender cure your?" "E told me to cut the legs off me bed! Ain't nobody under there now!"



Provincial Flower: Pitcher Plant

The pitcher plant is found primarily in bogs and marshland throughout the province. It has a large wine-red flower with a red and gold centre, and hollow pitcher-shaped leaves are attached to the base of the stem. An insectivorous plant, it feeds off the insects that become trapped inside when the leaves fill with water. This water is an old fashioned remedy for pink eye.

I'se The B'y

I'se The B'y that builds the boat and I'se The B'y that sails her and I'se The B'y that catches the fish and Brings 'em home to Liza Chorus:

Hip-yer-partner Sally Tibbo Hip-yer-partner Sally Brown Fogo, Twillingate, Morton's Harbour, All around the circle Sods and rinds to cover your flake, Cake and tea for supper Cod fish in the spring of the year, Fried in maggoty butter Chorus

I don't want your maggoty fish They're no good for winter Well I can buy as good as that, Way down in Bonavista! Chorus

I took Liza to a dance, As fast as she can travel, And every step that she could take, Was up to her knees in gravel Chorus

Susan White she's outta sight, Her petticoat wants a border, Well old Sam Oliver in the dark, He kissed her in the corner! Chorus

I'se The B'y that builds the boat and I'se The B'y that sails her and I'se The B'y that catches the fish and Brings 'em home to Liza Chorus

Harbour LeCou

As I rowed ashore from my schooner close by A girl on the beach I chanced to espy; Her hair it was red & her bonnet was blue And Her place of abode was Harbour LeCou. O boldly I asked her to walk on the sand She smiled like an angel & held out her hand So I buttoned me guernsey & hove way me chew In the dark rolling waters of Harbour LeCou. My ship she lay anchored far out on the tide As I strolled along with the maid at my side I told her I loved her, she said "I'll be true" As I winked at the moon over Harbour LeCou. As we walked on the sands at the close of the day I thought of my wife who was home in Torbay; I knew that she'd kill me if she only knew I was courting a lassie in Harbour LeCou. As we passed a log cabin that stood on the shore I met an old comrade I'd sailed with before He treated me kindly, saying "Jack, how are you?" It's seldom I see you in Harbour LeCou." And as I was parting, this maiden in tow He broke up my party with one single blow, Saying "Regards to your missus and wee kiddies too I remember her well, she's from Harbour LeCou." I looked at this damsel a-standing 'long side Her jaw it dropped and her mouth opened wide And then like a she-cat upon me she flew And I fled from the furies of Harbour LeCou. Come all you young sailors who walk on the shore Beware of old comrades you'd sailed with before Beware of the maiden with the bonnet of blue And the pretty young damsels of Harbour LeCou.

Newfoundlanders

The moment you lose your faith in people, I recommend you save up your pennies and take a

trip to Newfoundland. Meet the Newfoundlanders and your faith will be restored. You will meet total strangers and they will become friends. You will walk in as an unknown soul and come out with buddies who'll stand up for you in any fight. You will hear them laugh at themselves, sing songs and tell tales. They will take life's curves with grace and know that being alive is a whole lot better than being dead. They will treat you for who you are and not put on phony airs. If you need a hand, you get an army. They will take you in, buy you a round, make you part of the family and by the time you leave the Rock, you'll fall in love with the place. You see, Newfoundlanders are Newfoundlanders wherever they go. After all, as John Crosbie once said, you can always tell the Newfoundlanders in Heaven, they're the ones who want to go home!

If Your Faith is Sagging, Hug a Newfoundlander!!!

Rick Bell. Calgary Sun

Lukey's Boat

Well ole lukey's boat is painted green. ha me boy's. lukey's boat is painted green. The prettiest boat that you've ever seen. A'ha me boys a riddle I day. A'ha me boys a riddle I day. Well oh. lukey's boat's got a fine pore cutty.

Ha me boys. Lukey's boat's got a fine pore cutty. And every seam is chinked with putty. A'ha me boys a riddle I day. All together. A'ha me boys a riddle I day. Well i says lukey the blinds are down. Ha me boys. I says lukey the blinds are down. Me wife is dead and she's underground. A'ha, me boys a riddle I day A'ha me boys a riddle I day. Well I says lukey I don't care ha me boys. I says lukey I don't care. I'll get me another in the spring of the year.

A'ha me boys a riddle I day. A'ha me boys a riddle I day. ya. Well ole lukey's rolling out his grub. Ha me boys. Lukey's rolling out his grub. One split pea. In a ten pound tub. A'ha me boys a riddle I day. A'ha me boys a riddle I day. Lukey's boat's got high topped sails. Ha me boys. Lukey's boat's got high topped sails. The sheet was planched with copper nails. A'ha me boys a riddle I day. A'ha me boys a riddle I day. Lukey's boat is painted green. Ha me boys. Lukey's boat is painted green. It's the prettiest boat that you've ever seen. A'ha me boys a riddle I day. All together a'ha me boys a riddle I day. A'ha me boys a riddle I day. One more a'ha me boys a riddle I day.

A little Newfoundland boy

A little Newfoundland boy was sitting on a rock with a gallon of turpentine & shaking it up & watching the bubbles. A little while later a Priest came along & asked the little boy what he had. The little boy replied, "This is the most powerful liquid in the whole world, it's called turpentine!" The Priest said "Oh no, my son, the most powerful liquid in the world is Holy Water. If you take some of this Holy Water & rub it on a pregnant woman's belly she will pass a healthy baby!" The little boy replied, "If you take some of this here turpentine and rub it on a cats behind he'll pass a Harley Davidson!"

The Power of a Hug

Hugging is healthy. It helps the body's immune system. It cures depression. It's rejuvenating. It has no unpleasant side effects. It is God's miracle drug! It is all natural, it contains no

chemicals, artificial ingredients, No pesticides and no preservatives! Hugging is practically perfect. There are no parts to break down, no monthly payments, non-taxable, non-polluting & of course..... It's fully returnable!!

Things You Should Know

- * Nearest medical facility is the Clinic in the Pharmacy here in the Valley (709-955-2443) or the Dr. Charles L. Legrow Health Center (709-695-2175) in Port-aux-
- * West Coast Veternary Service, 104 Main St. Stephenville, ph. 709-283-3002
- * It is illegal to drive while using a hand-held cell phone in Newfoundland.
- * In NL there are four seasons, Moose Season, Rabbit Season, Duck Season & Fishing Season!
- * Our average accumulation of snow over the winter months would be around 2 feet. The coldest averages around -10 degrees Celsius (15 to 20 degrees Fahrenheit). An average warmest day would be around 28 degrees Celsius.
- *Eat your veggies! Anyone going on the Marine Atlantic Ferry should be sure to eat your "root vegetables" or cook them and put them in your refrigerator. If not they will be taken from you before you go on the Ferry in Port aux Basques.
- * Harmonized sales tax is 15% (Exemption: groceries).
- * Time Zone: Newfoundland is 30 minutes ahead of Atlantic Standard Time (Maritime Provinces) and 1 1/2 hours ahead of Eastern Standard Time (Toronto & New York).
- * The legal minimum age to purchase or consume alcohol in Newfoundland & Labrador is 19.
- * Its illegal to drive with a blood alchol limit exceeding .08 milligrams of alchol in 100 ml of blood.
- * The use of seat belts is mandatory for all drivers and passengers. A child less than 9kg. must be secured in either an infant carrier or a car seat.

*To fill a bottle or a detatchable tank Hardware on with Propane - Home Doyles Station Rd, Doyles. Ph. 709-955-2211. To fill your RV with Propane visit Battlefield Equipment on Maple Valley Rd in Corner Brook - Ph: 709-634-2610.

*Stats on the Millville/Searston Gut Bridge - it was engineered/designed by Mabey Bridge Ltd in the UK. The Canadian distributer is Algonquin Bridge Inc of Barry, Ont. Atlantic Bridge Systems Inc. -Eric Snelgrove Owner/president, was the Atlantic Canada agent & on site assembly advisor. This type of bridge is relatively new. There are only 5 of this type in North America. All 5 are here in Atlantic Canada in the following locations, Paradise River, Labrador. Bridgwater, NS. Fredericton NB. Tusket Falls, Yarmouth, NS and here! This one is the longest of the 5 at 500' over a center pier. It weighs over 350 tons, it has over 12,000 bolts, the steel cost approx \$1,700,000.00. Construction assembly of the steel only + launching time took from Aug. 9th to Sept. 28th (2012)

ATV Touring and ATV/SBS (side by side) Rentals, T'Rail accessibility, hundreds of Kms. of trail system, from old logging roads, to coastal scenes. We cater to individual and group request! paulandruth@nf.sympatico.ca Ph: (709)649-0601 (709)645-2169

- * Moose if you see one on or near the highway, slow down and prepare to stop. Pay attention to warning signs. A sign reading "Caution, moose next 11 kilometers" means moose cross there frequently.
- When Newfoundlanders refer to "fish" they are talking about Cod; any other species are referred to by their
- * There are no snakes, skunks, porcupines or raccoons in Newfoundland.
- John Cabot discovered Newfoundland in 1497, this was only 5 years after Christopher Columbus had made his famous first voyage. In the 15 & 16 century both the French & Brithish claimed the fishing rights off Newfoundland. French, Portuguese & Spanish all fished around the Island in those early days.
 - * Berries you need to know about:

Bakeapple - the name comes from the French... baie qu'appelle... meaning "what is that berry called?" It is internationally known as a Cloudberry. It is similar in appearance to a large raspberry, some say it has a distinct honey/apricot-like flavour. They are generally ready for picking around mid August.

Partridgeberry is internationally known as the lingonberry. This relative of the cranberry family is low mat forming evergreen shrub with tiny rounded leaves. The berry is dark red in color, ripens through September's frost and is tart in taste.

Blackberry is also known as the crowberry, is similar in appearance to a partridgeberry or blueberry. The season usually begins in July and lasts until the

Wild Blueberry -There are several species of blueberries worldwide of which one, possibly two grow in Newfoundland. The picking season is anywhere from mid-August to late September. Very sweet in taste they are considered far superior to their cultivat-

- Radio stations: 97.7 FM & 1230 AM
- * Local Television Stations are NTV-11 and CBC-6

Bird Sightings The following is a list of what a visiting Birder to the Codroy Valley saw & recorded between June 8-10, 2013

Common Loon Northern Gannet Double-crested Cormorant Great Blue Heron Canada Goose American Black Duck American Wigeon Ring-Necked Duck Osprey Bald Eagle Northern Harrier Sharp-shinned Hawk Northern Goshawk Merlin Spruce Grouse Piping Plover Greater Yellowlegs Spotted Sandpiper Common Snipe

Ringed-billed Gull

Herring Gull Great Black-backed Gull Common Tern Black Guillemot Mourning Dove Ruby-throated Hummingbird Hairy Woodpecker Northern Flicker Yellow-bellied Flycatcher Alder Flycatcher Eastern Phoebe Tree Swallow Bank Swallow Barn Swallow Blue Jay American Crow Common Raven Black-capped Chickadee Boreal Chickeadee

Winter Wren Ruby-crowned Kinglet Swainson's Thrush Hermit Thrush American robin Gray Catbird Cedar Waxwing European Starling Solitary Vireo Tennessee Warbler Yellow Warbler Magnolia Warbler Yellow-rumped Warble Black-throated Green Warbler Blackburnian Warbler **Bay-Brested Warbler** Blackpoll Warbler Black-and-white Warbler American Redstart Ovenbird

Northern Waterthrush Mourning Warbler Common Yellowthroat Wilson's Warbler Savannah Sparrow Fox Sparrow Song Sparrow Lincoln's Sparrow Swamp Sparrow White-throated Sparrow Dark-eyed Junco Bobolińk Common Greckle Purple Finch Pine Siskin American Goldfinch Evening Grosbeak House Sparrow

NO

22

Conversion Information

Metric to imperial measure

When you know	Multiply by	To convert to:
When you know:	Multiply by:	
Centimeters	0.4	inches
Meters	3.3	feet
Kilometers	0.63	miles
Hectors	2.5	acres
Kilograms	2.2	pounds

Imperial to metric

When you know:	Multiply by:	To convert to:		
Inches	2.5	centimeters		
Feet	0.3	meters		
Miles	1.6	kilometers		
Acres	0.4	hectors		
Pounds	0.45	kilograms		

Laugh a little: A Newfoundland fisherman was walking along

and notices a man drinking from his pond, with his hand. The Newfoundland man shouts: "Eh By'e dunt be drinkin out a der pond dar. Tis like da out-ose!" (which means: "Don't drink the water... God knows what might be in it.")

The Mainlander shouts back: "I'm a tourist from away. I don't understand your Newfoundland gibberish. Can you speak English? The Newfoundlander shouts back. "Use two hands, you'll get more!!"

DISCLAIMER...

Downey's Camping Limited endeavors to provide accurate, up to date and truthful information in this brochure; however, neither Downey's Camping Limited nor any of its employees, agents, associates or ownbrochure, however, lettler Downey's Camping Limited not any of its employees, agents, associates of owners make any representations or give any warranties, whether expressly or implied, as to the use of this brochure, the information, content, materials and products advertised in this publication and the availability of the same. While the utmost care has been taken in the compilation of this work, Downey's Camping Limited, the authors, editors, and publishers of this publication take no responsibility for any loss or damage suffered by any person as a result of the reliance upon the information contained therein. Neither Downey's Camping Limited nor any of its employees, agents, associates or owners or other related entity accept responsibility for any application, use or interpretation of the information contained in this publication and **disclaim all liability** for direct, indirect or consequential damages or loss resulting from the use of this work. No responsibility is accepted for loss or damage incurred as a result of directly or indirectly using this publication or any information contained within it.

OTHER DAY TRIPS from page 8

Soon you will be able to view The Red Island Art Gallery, this is the first original French settlement and is now owned by Abbott & Halburton. Take notice of the French School, Radio center, Museum, Offices & Church. The gallery is a stop you won't want to miss. You may want to gas up in Mainland. In Lourdes keep a look out for Our Lady of Lourdes Grotto, another interest-

ing stop. Sylvia & Gail will be happy to show you around! West Bay was actually set up as a recreation place for the USA residents during their stay in Stephenville. By this time you are probably getting a little peckish, well Oliver's Restaurant in Piccadilly is the place to stop. Marlene will take care of you & be sure you don't go away hungry! Also in Piccadilly stop by Parkview Variety for your "One Stop Shop" including Gas. Say hello

to Alban & Regina, while there inquire about the nearby **Folded Rocks**

This is just a taste of what you would find while spending a day exploring the Port au Port Peninsula and area. Be sure to allow time to arrive back to **Grand Codroy RV/tent Camping Park** before dusk - sit back, relax and enjoy another beautiful evening embraced by the warmth of a glowing campfire sunset!

Hiking Trails

GRAND CODROY RV/TENT CAMPING PARK WALKING TRAIL

Degree of difficulty: Easy
---Approximately I km
Some of the different species of birds you may see are:
Yellow-Rumped Warbler,
American Red Brested Robin,
Savannah Sparrow, White
Throated Sparrow, Pine Siskin,
Ruffed Brouse, Grey Jay, Black
& White Warbler. Some of the different species of plants that you will see are: Golden Rod,
Raspberry Bushes, Blue Flag
Iris, Common Butter Cup, Musk
Mallow, Bunchberry and many kinds of Mosses...

From the Guestbook in the Campground!

As soon as I entered the walking trail, I was enveloped in silence, profound silence. It was then that I realized that the experience was what I've been looking for all my life....complete silence and an aloneness that was just me...The Earth and my God. I found it on a little walking trail in the Codroy Valley in the Grand Codroy RV/tent Camping Park! Thank you....I shall never forget it.

B. Pomeroy USA

STARLITE TRAIL

Degree of difficulty: Moderate ••• Approximately 1.8km
Trail runs up to the top of the Long Range Mountains with several lookout and picnic stops along the way. There is also a trail that branches off around the side of the mountain to Campbell's Brook. Excellent view of the Codroy Valley. Some of the different species of birds that you will see are: Beware of the nesting Goshawks, they have been known to attack...best to carry a stick! Yellow Throated Warbler, Black Throated Green Warbler, Yellow Rumped Warbler, American Red Start, Blue Jay, Bald Eagle, American Red Brested Robin, Savannah Sparrow, White

Throated Sparrow. Some of the different species of plants thay you will see are: Blue Flag Iris, Common Buttercup, Bunchberry, Cow Parsnip, Rough Stemmed Golden Rod, Pearly Everlasting, Raspberry Bushes and Many different trees & shrubs.

BROOM'S BROOK ROAD

Degree of difficulty: Moderate (some small brooks to cross) •••Approximately 2.45km Different species of birds that you will see are: Common Yellow Throath, Black Throated Grey Warbler, Yellow-rumped Warbler, American Red Start, Hairy Woodpecker, American Red Brested Robin, Savannah Sparrow, White Throated Sparrow, Cedar Waxwing, Pine Siskin, Ruffed Grouse, Ruby-Throated Humming Bird, Tree Swallow, Grey Jay, Northern Wheatear, Black & White Warbler Some of the different species

of plants that you will see are: Golden Rod, Raspberry bushes, Foxglove, Garden Forget Me Not, Blue Flag Iris, Sheep Sorrel, Common Butter cup, Canadian Burnet, Musk Mallow, Comrnon St. Johns Wort, Bunchberry, Cow Parsnip

CODROY VALLEY INTERNATIONAL WETLAND TRAIL

Degree of difficulty: Light ***Approximately 3.43km return Home to one of Canada's most prolific sites for migratory waterfowl. Trail runs along the banks of the Grand Codroy River. A bird watcher's paradise with sea birds and song birds of every description, from humming birds to Great Blue Herons. Trail is well marked and has rest areas.

SARG. CRAIG GILLAM-MARK ROCK TRAIL

Degree of difficulty:
Moderate. •••Approximately
3km.

Will take you to the top of the mountain. This trail begins just west of South Branch off Route 1 –TCH.

THE GORGE

Degree of difficulty -Difficult •••Approximately 8 km Takes you along a well marked trail up South Branch River. Scenery is outstanding! (Make it a day, pack a lunch) and it would require a Guide.

GRAND BAY WEST TRAIL

Degree of difficulty: Light. Approximately 5.44km
Enter on Kyle Lane or Taverner Dr....Stroll along the boardwalk overlooking the ocean and take a breath of the fresh air and taste the salt water; a moment that will captivate you. Pack a lunch and enjoy the beautiful sandy beaches, just minutes from the Town of Port aux Basques!

HARVEY TRAIL (ISLE AUX MORTS)

Degree of difficulty: Moderate ----Approximately 4.25km.
Interpretation panels along the trail tell stories of shipwrecks, heroic rescues, Ann & George Harvey and Newfoundland dogs. There is a mural at the end of the trail and a gazebo on the high point. You can make a loop from the Hariman Safe Haven Cafe.

BARACHOIS FALLS TRAIL

Degree of difficulty: Moderate ---- Approximately I km.
This trail is made of some gravel & a lot of boardwalk. Beautiful trail that leads you to a fantastic view of the Falls with a nice resting spot that has a picnic table where you can sit & enjoy your picnic! View lots of Pitcher Plants along the way.

ROSE BLANCHE TRAIL

Degree of difficulty:
Moderate. ***Approximately
4 to 5 hour walk. This trail is
a combination of historic footpaths and community roads
.Walk includes the community,
and a trip to the lighthouse.
The trail offers lookout points,
views of fiords, the ocean
and the village. Some steep
hills.

For some suggestions for good NL hiking trails go to www.artandcarol.ca

Attitude

A famous writer was in his study. He picked up his pen and began writing "Last year, my gall bladder was removed. I was stuck in bed due to this surgery for a long time. The same year I reached the age of 60 and had to give up my favourite job. I had spent 30 years of my life with this publishing company. The same year I experienced the death of my father. In the same year my son failed in his medical exam because he had a car accident. He had to stay in the hospital with a cast on his leg for several days. And, the destruction of the car was a second loss" His concluding statement: "Alas! It was such a bad year!"

When the writers's wife entered the room, she found her husband looking dejected, sad and lost in his thoughts. She carefully and surreptitiously read what he had written and silently left the room and came back shortly with another piece of paper on which she had written her summary of the year's events and placed it beside her husband's paper.

When her husband saw that she had written something in response to his account of the year's events, he read::

"Last year I finally got rid of my gallbladder which had given me many years of pain. I turned 60 with sound health & retired from my job. Now I can utilize my time to write better & with more focus & peace. The same year my father, at the age of 95 without depending on anyone & without any critical conditions, met his Creator. The same year, God blessed my son with life. My car was destroyed, but my son was alive & without permanent disability. " At the end she wrote: "This year was an immense blessing & it passed well!!!"

Moral

In our daily lives we must see that it's not happiness that makes us grateful, but gratefulness that makes us happy! Attitude is everything & attitude is the one thing that we always, in every circumstance, have control over.

Distance Chart

CV= Codroy Vally (Park)
CR= Cape Ray
PAB= Port Aux Basques
Mrg= Margaree
IAM = Isle Aux Morts

BI= Burnt Island RB= Rose Blanche SB= South Branch CA= Cape Anguille All Distances Measured in KMS

	CV	CR	PAB	Mrg	IAM	ВІ	RB S	в с	Α
CV		19	34	47	50	58	75	21	20
CR	19		15	28	31	39	56	40	39
PAB	34	15		13	16	24	41	55	54
Mrg	47	28	13		9	17	34	68	67
IAM	50	31	16	9		8	25	71	70
ВІ	58	39	24	17	8		17	79	78
RB	75	56	41	34	25	17		96	95
SB	21	40	55	68	71	79	96		41
CA	20	39	54	67	70	78	95	41	

Distances from the Codroy Valley to:

St .John's 871 klms Gander 534 klms

Deer Lake 234 klms Stephenville 132 klms

Another Day Trip

Take the Trans Canada Highway (Route 1) west from Doyles and visit Cape Ray, Port aux Basques, (Home of the Astrolabe), Margaree, Fox Roost (Red Fox), Isle aux Morts (Isle of the Dead), Rose Blanche (White Rock), and Harbour LeCou (made famous in a Newfoundland song). Along the way take particular notice of the Hanging Valleys, Wreckhouse & the Horizontal Wave Forest all of which you will see between the 406 & 408 exits.

HANGING VALLEYS

Hanging valleys are often associated with valley glaciers, joining the main valley along its sides

They are the product of different rates of erosion between the main valley and the valleys that enter it along its sides. The floors of the tributary valleys are eroded and deepened at a slower rate than the floor of the main valley, so the difference between the depths of the two steadily increases over time. The tributaries are left high above the main valley, hanging on the edges, their rivers and streams entering the main valley by either a series of small waterfalls or a single impressive fall. Take notice of the amazing effects of time and the spectacular glacial carvings such as the hanging valleys, which have been present in the area for tens of thousands of years and are a common feature of the awesome Long Range Mountains. Where the road crosses the little Codroy River, south of Tompkins, stop and look southeast towards the mountain front. You are facing directly at one of the hanging valleys - the ushaped 'V' and the lip, which has a small notch eroded by the brook. There are several more hanging valleys to the north and south. These Mountains are 10 thousand years older than the Rockies; they are part of the Applachain Chain. Table Mountain stands at an altitude of 1700 feet and is easy to identify by its flat top. In 1942 during WWII the 821st Wire & Signal Maintenance Company erected & operated seven United States Telephone and repeater stations across the Province. Table Mountain was the site of one of these operations.

WRECKHOUSE

Winds in access of 200 km per hour have been recorded (on rare occasions) in this area. The name Wreckhouse came about because of these high winds and their ability to blow trains off the tracks. A gentleman by the name of Lochie MacDougal (1896-1965), the human wind guage, was engaged by the Reid Newfoundland Railway (later renamed the Canadian National Railway in 1949 - the year that Newfoundland joined Confederation) to telephone railway officials about impending dangers due to wind conditions. On one such occasion when his advice was not taken seriously, twenty two rail cars were completely blown off the tracks. Although not formally educated, Mr. McDougall, being quick of mind and wit, instantly took advantage of this incident, claiming he could actually sniff the wind. Consquently, gaining the title of Gale Sniffer Extraordinaire to the Newfoundland Railway. Lochie & his wife Emily raised a family of 12 children here and made a living off farming and trapping.

ping. HORIZONTAL WAVE FOREST

(located just east of Route 408 exit)

Strange wind patterns have caused the hillside to have a wavy appearance, looking as if some areas have no trees while other areas have an abundance.

Cape Ray (Route 408) is the site of the Dorset Paleo Eskimo hunting camp. It is also the location where the Newfoundland end of the first submarine cable landed in 1856 to link Newfoundland to the remainder of North America. To gain knowledge on all the activity in Cape Ray in recent years look up information on the Maritime Atlantic Link Project. The Maritime Atlantic Link will allow Nova Scotia to import hydro electricity from the Muskrat Falls generating station in Labrador, which is being developed by Nalcor Energy as part of the Lower Churchill Project. View the Cape Ray Lighthouse & Heritage Train Site as you admire the beautiful Sandy Beach that extends for miles right on down to Grand Bay. Cape Ray is bordered by Table Mountain (1700 feet) which is accessible by a trail for budding mountaineers and photographers.

Port Aux Basques a natural deep water port and ice free harbor that faces the Gulf of St Lawrence, has been welcoming visitors for 500 years. From the Basques fishermen in the 1500's who found the ice-free harbor a safe haven, to ferry passengers who commenced arriving on the "Bruce" steamship in 1898 to take the railway across the island. 1998 was the 100th anniversary of the first trans -island train and ferry service connecting Newfoundland and Canada. At the Heritage Train Site the railway station has been restored as an interpretation centre/craft shop and an original train (the Newfie Bullet) stands alongside. This Town offers modernized facilities providing shopping, business, educational, health care, recreational and the very important Ferry Service to the Mainland of Canada. Visit **Port Side Restaurant** in Hotel Port aux Basques to treat yourself to a delicious meal from their full menu... including Traditional Newfoundland dishes as well as dishes prepared with wild game such as moose & bear! Alma's Restaurant in the Grand Bay Mall offers a hungry traveler a large selection of delicious home-cooked meals to choose from. Enjoy a taste of NL... Harbour Restaurant/1 Ton Pub & Grill offers a perfect view of Port aux Basques Harbour, you can watch the ferry come or go while you enjoy your meal!.. The Captain's Dining Room located in the St. Christopher's Hotel - offers daily specials, home-cooked Newfoundland dishes, as well as a fine selection of fresh seafood! These as well as many other eateries will

provide you with lots of choices to fill your bellies!

Just outside Port aux Basques on Route 470 continue your scenic drive and drop in to Margaree/Fox Roost This small community is rich in warmth and friendliness. Margaree is home to the Seashore Restaurant, opened in 1975 by Gabe Billard, (original Fishplant owner) Say hello to the owner & operater, Pauline or call 698-3751. A stop here will surely tickle your taste buds! All you can eat Sunday Brunch 10am to 1:30pm. Wednesdays Wing night & Thursdays Steak Night 4pm 8:30pm....Full menu available as well every day during regular hours Mon.-Sat 11:30am-8:30pm & Sunday 9:30am-8:30pm. Misery Point Fishing Livyer's Station in Margaree, reflects the way that fisher folk and their families lived in the late 1800's in a fishing settlement in rural Newfoundland.

Enjoy an experience of a lifetime with Chris of "Chris's Boat Tours"... book now, cod & shark fishing season starts July 1st. You can go out cod jigging, catch your quota of 5 fish, come in have them cleaned, fillet & ready for the pan! Or you could book to go Shark Fishing (catch & release)... call Chris for all the particulars at 709-695-6764. Whatever you decide you will certainly make lasting memories!

Isle aux Morts (Isle of the Dead) The home of the heroic Newfoundlander, Mr. George Harvey, who with the help of his daughter Ann and their NL Dog, Hairyman, rescued some 160 men, women and children from the illfated brig Dispatch in 1828. The Harvey Trail, at the end of Cemetery Road, is one of the most popular hikes in the area. On May 30, 1983 the province declared the area where the Mushrow Astrolabes was found an historic site. The Mushrow Astrolabes are rare navigational instruments. There are only 33 in the world and 4 in Canada. Two were found here in Isle aux Morts. These Astrolabes are dated 1617 and 1628 and were made in Portugal. The other rare part about this story is that they were both found on different dives, different vears, different shipwrecks, by the same scuba diver, Wayne Mushrow, off the South Coast near Isle aux Morts. This little Town boasts one of the Provinces few Marine Service Centers capable of lifting trawlers up to 100 tons and in access of 75' from the water. This center has enough storage space for 50 boats. A stop at the Hairman Safe Haven Cafe & Craft Shop will be a delightful stop & reward you with the opportunity to enjoy a traditional NL meal & do some gift shopping while you wait. Ph. 698-3032. The Walter House is another nice stop. This house is over a 100 years old and served as the first school and chapel in the Town. It is the only A-frame building now standing in the community. It is now being used as a community museum and displays artifacts and memorabilia from residents of the community.

Burnt Islands Like most out port communities Burnt Islands depends on the fishing industry for its livelihood. The people in the community are steeped in Newfoundland tradition, and are accustomed to making visitors feel welcome. **Hook & Line Interpretaion**

Centre, visit the Coffe Shop & enjoy a snack or a meal, view the fine selection of local crafts, and learn about the areas' history and fishing culture. If you are lucky you may have the opportunity to talk with some local fishermen as they prepare their gear!

Rose Blanche (White Rock) Like most Newfoundland out ports Rose Blanche is one of many tiny fishing towns - but this tiny town is serene in that it is surrounded by rocky terrain that adds to its splendor. The very narrow winding streets through the Town also makes this area quaint & extremely picturesque! The main tourist attraction is the Old Stone **Lighthouse** that is located on what is lovingly referred to as The Neck! No other structure remains from the earliest days of this community's history but the Lighthouse. Built 1871-73 from a nearby granite quarry, this lighthouse stands as a proud sentinel of our shores. D&T Stevenson, lighthouse engineers from Edinburgh, Scotland, designed the original lighting apparatus. This is the family of noted author Robert Louis Stevenson.

Diamond Cove A small community located on the outskirts of Rose Blanche. The community got its name from the surrounding white cliffs that were thought to contain diamonds. Diamond Cove still in its natural beauty is a delight for artists and camera buffs.

Harbour Le Cou – was named by the French, meaning neck of the harbour. This scenic community is nestled between the surrounding mountains located along the shoreline of Newfoundland. Often during the summer, yachts use the harbour as a haven against high winds and rough seas.

A Costal Passanger Ferry travels to the isolated communitie of LaPoile on the South Coast. This ferry leaves Rose Blanche at 4pm every day. It leaves LaPoile Monday to Saturday at 8 am, except for Sunday it leaves at 10am. This ferry is aprox 1:30 hrs. to 1:45 hrs. long. This ferry is not equipped to carry passanger vehicles. There are some accommodations in LaPoile. Or take Route 480 the Caribou Trail to Burgeo and then take the Ferry to visit Ramea and back to our Campground.

OTHER DAY TRIPS

...that you can take from our Campground are to leave in the morning and enjoy a day visiting Route 405, 404, 403, 461. Continue on to Route 490, be sure to visit the **K'Taqamkuk Mi'kmaw Museum** in St. Georges, this will prove to be a very interesting stop. Routes 460 that will take you through the beautiful Town of **Stephenville**, once known as the "Acadian Village". From 1848 – 1870 Stephenville was called Indian Head. During WWII the US established the Ernest Harmon Air Force Base just outside the town. Yet today you will find many streets that have names such as New Mexico Drive, Carolina Ave, Stephenville has a population of approximately 8,000 and is the main service center for the entire region. Hartery's Family

Restaurant on Main Street will serve you up a delicious home cooked meal in a nice friendly athmosphere - on Thursday you could try a traditional Newfoundland Jiggs Dinner! Another great stop to satisfy your appetite is Islander's At the Airport 9am-6pm every day except closed on Monday. Jiggs Dinner on Sunday. To inquire about their daily special refer to their website or call 709-643-6314 Route 460, the French Ancestor's Route, travels along the Port au Port Peninsula which offers a number of nice trails that cater to different skill levels. The **Gravels Walking Trail** is one which is a 4 km easy walk and it takes you along the rocky shoreline of Port au Port Bay. The scenery is spectacular! One of the first stops in Port au Port you can visit Secret Cove Brewery owned/operated by Jason & Sheila, enjoy their brew & many stories about their new business.... ask about their tap handles (tell them Alice told you to ask:)

As you continue along the French Ancestor's Route you won't want to miss Our Lady of Mercy Historic Church, the largest wooden structure in NL. Construction began in 1914 and it was consecrated in 1925. Adjacent to the church is Our Lady Of Mercy Museum, Gift Shop & Tea Room. Denise will treat you to a very interesting tour! The Pine Tree USAAF Radar Station can be seen from the Church. At Lower Cove you will notice the Limestone & Dolomite Quarry. Ships come in this deep sea port where they are loaded by conveyer belt. This quarry has an inexhaustible supply! At Sheaves Cove take a short side road to the shore and enjoy the breathtaking view of Hidden Falls, if you have taken a lunch this is a nice place to sit and enjoy. If you are lucky you may get to chat with Robert the fisherman!

Cape St George, Mainland & Black Duck Brook are the three "French" Communities. Cape St. George has a French School with Grades K-8 and a French Center. Right across the street is the English School. Be sure to Drop by to visit the new War Memorial Site & pay tribute to those that served &/or lost their lives for our Country. Ozzies General Store, Post Office & Museum can also prove to be an interesting stop.

At Grand Jardin Cove you will notice some newly erected "Story Boards" that will give you a better idea of some of the history of the area. A stop at Boutte du Cap to view the **Bread Ovens** and read the "story boards" will give you a refreshing stroll & more history – be sure to bring your camera! As you continue on Route 463 to Mainland keep an eye open for the "story boards" telling you of a USAAF crash site. As you drive along take note of the Limestone Barrens, the same as you will see in parts of Gros Morne National Park.

In Mainland you will find The Cultural Heritage Center/Tea by the Sea as well as the Old School House Museum.

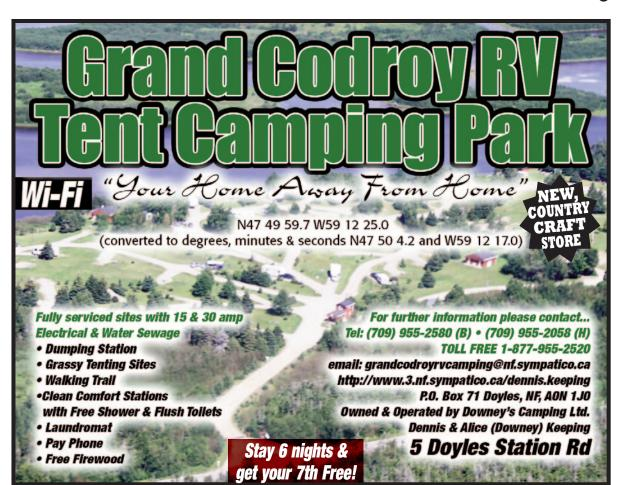


- Knitting Crocheting Sewing Quilting Dolls Clothes
 - Teddy Bears Jewelery Carving Preserves
- Boats
 Woodwork
 Christmas Decorations
 All Occasion Cards
 - NL Books Paintings & Prints Painted Rocks

99.9% Hand Made in Newfoundland & Labrador

OCATED IN THE GRAND CODROY RV/TENT CAMPING PARK

Check out the Facebook Page for - Country Crafts & plan your shopping from the comfort of your own Home!!





Are you looking for a new **SMILE?**

We have you covered! **Save \$250** when you purchase 8 or more veneers. Ask your dentist for an AurumSmile™ and use promocode Veneers2019. Visit **www.aurumgroup.com** for more information.

Exp. Dec 31, 2019. Not valid in the Province of Ontario.



Accidents Happen...protect your smile! Ask your dentist for a SportsFlex™ custom made mouthguard. Use promocode Sportsflex2019 to save 10%. Expires Dec. 31, 2019. Not valid in the Province of

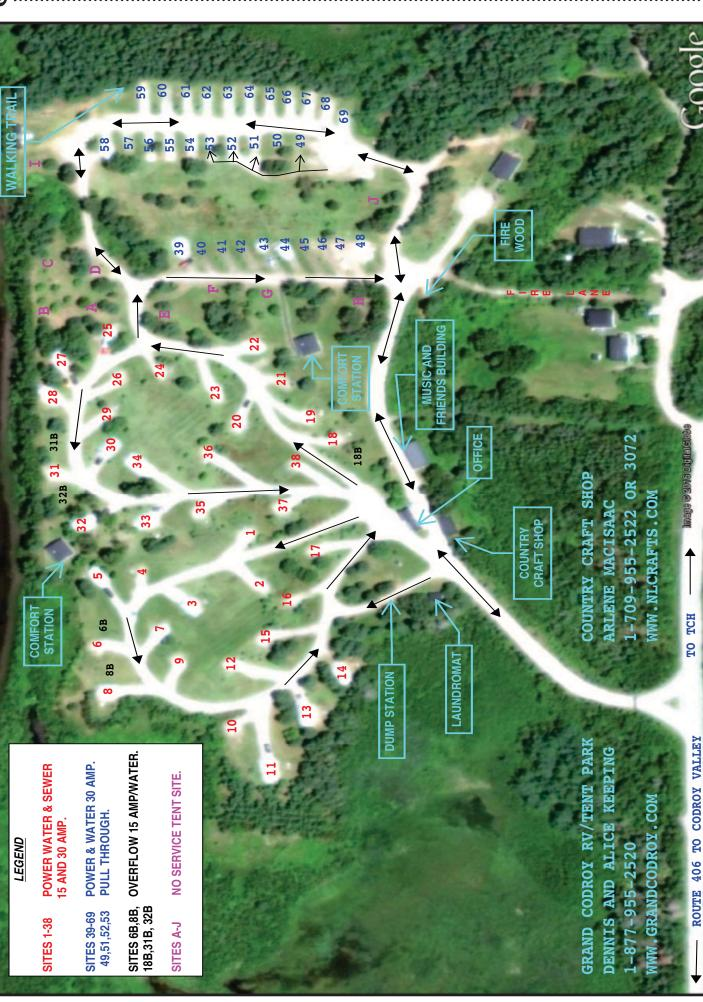




Custom Dental Jewelry...

Yes, it's a thing! Check out www.boccadimoda.com for more information!

BOCCA di MODA™



The Grand Codroy RV/Tent Camping Park

By Tim Robbins

As I pulled up to the Rock, what a sight to behold, When God made this place, He sure broke the mold, I sees the Table Mountains for me first glimps of bliss, And I says to meself, "They don't make em like this",

So I drives up the road looking for a quick home, On me crazy adventure with my need to roam, "Grand Codroy Campground" says there on the sign, Just got off the ferry and I needs to unwind.

Well it's quickly apparent how nice this place be, "I'll pitch a quick tent then tomorrow we'll see...."
Then the rains came a'rainin' and me stuff got all wet "If I asks they'd let me stay another night I bet",

Twas after I abandoned me poor soaking place,
That I meets these wonderful people,
Jason, Dennis & Alice,
And Arlene in the Gift shop
as I spies through the door,
Made a bit of a mess so I sweeps up the floor.


After stickerin' my guitar & a great night of fun, I thought to myself "My time here is done" So I packs up me car, but on the inside I'm torn, "Do I hit up St. John's, Deer Lake or Gros Morne?"

But here on the Rock, it's not about where you be, It"s the people, the culture & traditions you see, You'll never be lost & you'll always get through, No matter where you be, or where you be to!

With a couple days left, I plans me new track, And sure in me heart, I knew I'd be back, So sad on the inside, but a smile on me face, I will never forget me short time in this place.

And to Dennis, Alice, Jason & Arlene This here campground be the best that I've been, And to all who be here & those on their way..... I shan't have to say itbut enjoy your stay!

The Newfoundland Flag consist of four main color they are White, blue, red and gold.



White represens the snow and ice.
Blue represens the sea.
Red represens human effort.
Gold is our cofidence in ourselves.

mportant

Grand Codroy RV/ Tent Camping Park 709-955-2520 or 1-877-955-2520

709-695-2149 709-695-2405 Ambulance 709-695-4555 Marine Atlantic 1-800-341-7981

Labrador Ferry Information...

1-800-563-6353 or 1-866-535-2567

Budget Car Rentals.

N В

Ε

U

G

N F

Е

Α 0 N S R

Y E 0

0

Е

Α

Α L

N

С M 0 U S

0 A

L

Stephenville 709-643-5913 709-955-2443 Dovles Clinic

Humber Valley Veterinary Clinic, 709-634-3537 <u> 2 Herald Ave.</u> Millbrook Mall, Corner Brook A2H 4B5

Animal Health Center. 709-639-7051 13 Commercial St. Corner Brook A2H 7KB

> N 0

S

R L 0

Α K

Е

S

0 В

U X

D

N Α E 0 S P 0 Е N E Н

Α

С N E Α

Α

0 0 L T 0 Ε R 0 Α

BV

SCHEDULE of EVENTS **ACCESS CENTRE**

in Belanger Memorial School,

HOURS OF OPERATION

closed

closed

closed

G

L N

0 Α

Н

L

0 Т Α

M U Т

0 0 Ε

N

N

N S

Ε

L

Ε W

0 R

Е

10 am-2 pm

10 am-2 pm

5:30-8:30 pm

0

M 0 K

V 0 E S

G Ε

0 S

 $\overline{\mathsf{c}}$

В A P S

Н

S Α

T

Y

В

T

S

P

E

T

Α

С

G I

R T

R Е

Ε

F

R

Ε

P Е

U P

E R

5 pm-9 pm

Upper Ferry

Sunday

Monday

Tuesday

Thursday

Saturday

D

R G K

D

T I

Α

V Е R

Friday

Codroy Valley Communities & Family Names ←=

S S

Ε N W 0 D D Е

0 M P

L

Y Ε

G N E 0 S T

L S

S

Ε S E T N

R

0 R D 0 С D S

E

S

0

D

R \overline{c} $\overline{\mathsf{c}}$ 0 С R 0

L

Α G Е R

Ε

D 0 0 W F Н

Α

Α S N

0

L В Α R

0 T 0 В Α

Wednesday

955-3158

ANNUAL BIRD SURVEY

June 8th Wetland Center in Upper Ferry. Join Nature Conservancy of Canada for their Annual Bird Survey.

OCEANVIEW 50+ SENIORS CLUB

June 8th 'Bernie & The Boys' Dance 9:30 pm - 1:30 am

June 15th enjoy the music of The Breeze Band June 22nd enjoy an evening of Dennis Kendall's music.

June 30rd 'Good Times Band' Dance

Aug 3rd enjoy "Me & The Mrs." When they drop by to entertain Debbie 709-955-2272

SCREECH IN CEREMONY

June 27, July 16th, Aug 17th Want to be an Honorary Newfoundland? Want to take part in a Screech In Ceremony? Call for more information. 709-955-2520 Space is limited.

CANADA DAY CELEBRATIONS

July 1st Port aux Basques Bruce 11

Sports Center & Scott"s Cove July 1st Fire Hall In Codroy, Lots of Fireworks..... start at dusk!

BENJAMINS CIRCUS

July 2nd Coming to Port aux Basques

ISLE AUX MORTS

DAKOODENS

MUSEUM DAY

July 7 Port aux Basques...

Drop by & check it out!

Museum Day! Free admission,

cake etc. Something for all ages!

July 11, 24 & 30th Enjoy the hilarious local group "DaKoodens" as they perform their skits & take in a delicious hot supper at the same time. For tickets call 709-698-3441

SUMMER FESTIVAL

July 19, 20 & 21st takes place at the South Branch Social Center

ANN HARVEY DAYS IN **ISLE AUX MORTS**

July 25-28 2019. For more info contact Lydia at 709-698-3441 or visit www.isleauxmorts.ca

38TH ANNIVERSARY CODROY VALLEY FOLK FESTIVAL

Last weekend in July... One of the longest-running festivals on the island taking place since 1982. Featuring traditional and folk music. For more info e-mail chanmac5@hotmail.com

ASTROLABE DAYS

August 2-5th www.portauxbasques.ca

17TH ANNUAL RACE TO THE SEA

August 9 & 10... Starting in Cape Anguille at 7am & on to Rose Blanche. For more info racetothesea@gmail.com or call Randi at 695-7607 or call Kimberly at 695-4333

"Codroy Valley -Things to Do!"

St Ann's Parish Hall, **Upper Ferry**

Sunday: Bingo - 2:30 pm Chase The Ace - 6-7 pm Cards - 7:30 pm $(120^{7}s)$ Wednesday 500's 7:30pm

Fire Hall, Codroy 955-3279

South Branch Social Center -Entertainment every Sunday afternoon from 3 to 6 pm

Mountainview Club. St. Andrews

Tuesday: Cards (120's) 8:00 pm Wednesday: Local Entertainment 9:30 pm Thursday: Cards (45's) 8:00 pm

The Legend of the Newfoundland Tartan

Green... of pine clad hills. **Gold...** of the sun rays.

Friday: Bingo - 7:30 pm

White... of the cloak of winter's stern command.

Brown... of the Iron Isle. Red...

of the Royal standard for which our Fathers stood.

Bank Machines

The Leadine Edge **Credit Union**

Codroy Valley/ Port aux Basques

Mountainside Store Codroy Valley

Gillis Brothers Codroy Valley

E.W. Gales Ltd Codroy Valley

Valley Pharmacy Codroy Valley

Irving Mainway Port Aux Basques Bank of Montreal

Port Aux Basques Bank of Nova Scotia

Main Street Port aux Basques



St. Ann's R.C. Parish Mass Schedule

Contact number: 955-2250 St. Andrew's Sat. 7:30 p.m. Sat. 6:00 p.m. South Branch **Upper Ferry** Sun. 10:30a.m. Port aux Basques Sun. 1:30 p.m.

Port aux Basques mass held at Wesley United Church

Holy Trinity Anglican Church

Worship Services

For service times or more info call 955-2027 or 955-2546

N GU C L 0 R M 0 0 G Α **WORDS TO FIND:** Backlands Benoits Siding Cape Anguille Codroy CoalBrook Millville

Codroy Valley Cormiers Ryan Devoes Downey Doyles

Keeping Gale Gillis Great Codroy Loch Lomond O'Regan's

Searston South Branch St.Andrews **Tompkins Upper Ferry** Woodville Little Codroy River

Codroy Valley Day Trip

The Fish Plant could possibly provide you with a delicious fresh "catch of the day" for your dinner. Inquire about their lobster cooking process you may be able to purchase lobster already cooked! If your hair needs some attention just drop in and visit Maxine at The Total Look Beauty Salon or George's Salon.

As you back track over Route 406 until you reach Route 407 don't miss Chap's Garage. Stop in chat with Chap & enjoy his antique cars & memorabilia. Continue on here & you will come to the Grand Codroy Provincial Park which is a beautiful Natural Attraction for DAY USE ONLY. Enjoy a leisurely walk on the beach on either the sandy River side or the Ocean side. Please be considerate of the nesting endangered species the Piping Plovers & walk near the waters edge & keep your dog on a leash. This area is locally referred to as The Gut (refer to P.10 in Things you should know for Stats on this bridge). This Route will take in the communities of Searston, Lock Lomond, St. Andrews, Tompkins. Searston was originally know as the Gut and was established at the mouth of the Codrov River by 1907. It had become the Parish center of the area and the settlement was renamed in honor or the priest Monsignor Thomas Sears. Father Sears had arrived there in 1868 and built a Roman Catholic Church and roads to neighboring communities. The Silver Sands Restaurant & Lounge, fully licensed (originally the St Ann's Parish Priest House) offers a full menu with a nice dining atmosphere, friendly staff and an adjoining lounge & pool tables. For a taste of moose, order a marinated moose steak or a moose burger! Yummee! You can also drop by and enjoy Wing Night every Thursday and enjoy Free Pool & Darts! They also have VLT machines for your enjoyment - to place an order call 709-955-2500. If you need any Automotive repair, Sheldon will take care of you at Braggs Auto 955-2554! Lock Lomond (originally known as Lock Dale) takes its name from a small lake nearby, which, in turn, reflects the Scottish background of early settlers from Cape Breton. In the 1950's agriculture was booming, but with the increased competition from larger Canadian farms in the 60's & 70's commercial farming decreased drastically. St. Andrews is located on the banks of the Little Codrov estuary. This community was originally known as Little River but was later named after Msgr. Andrew Sears who was responsible for the construction of The Precious Blood RC Church which is also an historic site. Built in 1912, this timber frame church was built by local peo-

The style of the building is a vernacular interpretation of the Romanesque, with arched windows and keystone motifs on the main level, which are repeated in the clerestory. The front of the building has twin towers and the grounds feature a separate bell tower structure. The bell house was built in September 1940, and contains a bell which is over 100 years old. **Murrays Beach** is a beautiful place to spend an afternoon on a lovely sandy beach, bring your baithing suit & a picnic!

The Mountainview Club offers Wednesday night entertainment with local talent supplying the music. Come along and have a "scuff!" Bring your musical instrument and join in. Be sure to drop down to Camp 22 & brouse around the second hand store, you never know what you may find there! St. Andrews Na Creige 9-Hole Golf Course, par 35, from the top of the course the tourist has a spectacular view of the Long Range Mountains and the Little Codroy River. This is a breathtaking view that has to be seen and experienced to be fully appreciated. Bernadine's Beauty Salon brags 41 years of service and you can be sure of a few funny stories while you have your hair attended to.

The beautiful community of **Tompkins**, named after its early settlers, lies on the banks of the Little Codroy River. Home of Minnie White, the First Lady of The Accordion! (is now making beautiful music with the Angels). The old railway bed which is now part of the Trans Canada Trailways, can still be seen in both St. Andrews and Tompkins. **Hynes Chicken Villa** is a great stop for a hungry traveler. Paulines Chicken is THE BEST! "Treat yourself to one of Pauline's delicious Hynes Burger Specials" - to place an order phone 709-955-3313 (closed on

Mondays). About one kilometer East on the TCH from Route 407 exit, you will find the entrance to the **Starlite Hiking Trail**. (see more info on Page 9)

Then back to Dovles named from early settlers by the name of Doyle. Be sure to see our storyboard sigh down at the entrance to our walking trail that tells the story of the Doyle Family & our connection. This is the community where The Grand Codrov **RV/Tent Camping Park** is located, for some history on the Doyle family, inquire with the Park staff & we will be happy to fill you in on the family connection. This is also the area of the Valley where the Doyle's Train Station

once serviced the complete Codrov Valley. LaRick Home Hardware (is walking distance from the park) RV & camping supplies, propane (can just fill containers) & bottled water along with the usual. Canada Post - drop your Newfoundland postcards off here. Mountainside General Store also a Liquor Store & ESSO Gas station with Diesel Fuel, souvenirs & soft serve ice cream. This location has been a very well known "gas & conveniences" stop since the early 1950's when it was owned and operated by Wallace J. Gale. Valley Pharmacy Medical Clinic, be sure to pick up your weekly Gulf News. Check out their large selection of Newfoundland & Labrador Books. While in the area take advantage of the Codroy Valley Waste Management & Recycling Depot. The Credit Union can take care of all your Banking needs - they now have an ATM Machine for your

Now you are back at our Campground just in time to enjoy our magnificent sunset while you roast a few marshmallows over your campfire! And tomorrow you can visit South Branch & Coal Brook by going East on the TCH/Route1 - After traveling about 23km you will arrive at the exit that will take you around the scenic loop through the community of South Branch. Inquire to see if there is any entertainment going on in the Community Hall. The community of Coal Brook is where the only coal mine

ever existed in this area. However, they are no longer in operation.

Return to Grand Codroy RV/tent Camping Park. Sit back, relax & enjoy our beautiful sunsets then enjoy the beauty of the night sky as you try to locate the many constellations! On rare occasions you may even see the Northern Lights!! Or you can take a very relaxing stroll on our unique walking trail, it is only a kilometer long, makes a figure 8, has rest stops on the River and lots of interesting sign post to entertain you with words of "wit and wisdom." Keep your eyes open for the Beavers who are busy building their Lodge in the River!" If you inquire at the office they may even have some tasty homemade bread. Moose Farts &/or an Ice Cream Cone you could purchase to satisfy your evening sweet tooth! You will miss out on viewing (maybe even buying) something that is truly handmade in Newfoundland & Labrador, if you don't stop in to the new addition to our Campground - Country Crafts!

Tidbit of information:

The name "Jiggs' dinner" does not come from Newfoundland, it was adopted by Newfoundlanders from a world-wide comic strip in which corned beef and cabbage was the favourite meal of Jiggs, the main character.

If you are a Newfie you should be proud!

We were... the first province to respond to Titanic's distress signal, the first to vaccinate for smallpox, the first to host a transatlantic flight, the first to have wireless communication in the world, the first place to discover proof of the theory of continental drift;

We have... the oldest street in North America, the oldest city in North America, the oldest rock in the world, the oldest continuous sporting event (Regatta Day rules!), the largest university in Atlantic Canada, the most pubs per square foot in Canada (George Street), the longest running radio program in North America, caught the world's largest invertebrate (giant squid);

We are... the funniest people in Canada (ask anybody), the sexiest people in Canada (Macleans magazine survey), the only province that has four identifiable flags, the only province able to land the space shuttle (Stephenville), the most giving people in Canada (Stats Canada), the most sexually active people in all of Canada (what else are we gonna do?);

A Newfoundlander... built the world's first artificial ice arena, invented the gas mask, was once govenor of Northern Rhodesia, was with Abraham Lincoln at Gettysberg;

And... We are the only province to have its own... encyclopedia dictionary, pony, dogs, cultural publication.

Have a laugh with us...

convenience.

A Lawyer and a Newfoundlander are sitting next to each other on a long flight. The Lawyer asks if the Newfoundlander would like to play a fun game. The Newfoundlander is tired and just wants to take a nap, so he politely declines and tries to catch a few winks. The Lawyer persists, that the game is a lot of fun. "I ask you a question, and if you don't know the answer, you pay me only \$5, you ask me one, and if I don't know the answer, I will pay you \$500." This catches the Newfoundlander's attention and to keep the lawyer quiet, agrees to play the game. The lawyer asks the first question. "What's the distance from the earth to the moon?" The Newfoundlander doesn't say a word, reaches in his pocket pulls out a five dollar bill and hands it to the lawyer. Now, it's the Newfoundlanders turn. He asks the lawyer, "What goes up a hill with three legs and comes down with four?" The lawyer uses his laptop, searches all references. He uses the Airphone; he searches the Net and even the Library of Congress. He sends e-mail to all the smart friends he knows, all to no avail. After one hour of searching he finally gives up. He wakes up the Newfoundlander hands him \$500. The Newfoundlander pockets the \$500 goes right back to sleep. The lawyer is going nuts not knowing the answer. He wakes the Newfoundlander up and asks, "Well, so what goes up a hill with three legs and comes down with four?" The Newfoundlander reaches in his pocket, hands the lawyer \$5 and goes back to sleep!

A Newfoundlander was terribly overweight, so his doctor put him on a diet. I want you to eat regularly for 2 days, then skip a day and repeat this procedure for 2 weeks. The next time I see you, you should have lost at least 5 pounds. When the Newfoundland returned, he shocked the doctor by having lost nearly 60lbs! Why, That's amazing! The Doctor said "Did you follow my instructions?" The Newfoundlander nodded....."I'll tell you though, Lard thunderin, I t'aut I was going to drop dead on dat tird day!" From the hunger, you mean? asked the Dr. "No, from the dam skippin!"

Codroy Valley Day Trip

A delightful scenic loop. Begin your tour by exiting the Grand Codroy RV/tent Camping Park in Doyles and turning right onto route 406. Just minutes away you will enter the community of Upper Ferry; this community had its roots back before the 1st concrete bridge was constructed in 1926 across the Grand Codroy River. Before the bridge was constructed, people could only cross the river by ferry in summer, fall and spring or on the ice in the winter season. Ferries were situated along the river and Upper Ferry got its name from the ferry that was located the greatest distance up the river. Because of easy access to the water ways, ships and schooners were built in this area. As you drive down through Upper Ferry & enjoy the sceney, you will arrive at the The Wetland Interpretation Center. The Center provides information on the Grand Codroy Estuary, one of the largest and richest estuaries in Newfoundland & Labrador. A greater variety of waterfowl species stop here rather than anywhere else in the province - upwards to 300 different species of birds have been seen & listed. The beach area is also home to the endangered species the Piping Plover. It is the only wetlands in the province to receive Ramsar designation as "A Wetlands of International Significance" and 2019 marks its 32nd Anniversary. The Wetlands walking trail offers you an opportunity to "Bird Watch". This area also gives you an opportunity to view many of our wild flowers. This Center has added new technology that included an E-Bird Tracker, the only one of its kind in NL! If while visiting you wish to use your own device (Wi-Fi) or one of two computers available, for a small donation, the employees there will be happy to provide you with the password! Continuing on 406 St. Ann's RC Church (check Mass schedule on page 5). Enjoy a visit to St. Ann's Museum/Church Artifacs in the Parish House, 759 Upper Ferry RD. 10am to 3pm from Mon. - Friday. Stop to view & Remember those who served and paid the ultimate sacrifice at our Beautiful new War Memorial. Belanger High School & Public Library where internet access is available. Valley Service Station & Joe's Cafe (check out their meal menu -Thursday's at noon, enjoy their Jiggs Dinner, a traditional NL meal!) is located across from the school; Gas & Diesel fuel available - don't forget to get yourselves a soft serve ice cream! After crossing the long bridge turning right you find yourself in the community of **O'Regans** - Before the settlement of O'Regans was so called the place was known as Backlands. When the Newfoundland Nomenclature Committee was formed in 1904 the name was changed to O'Regans to commemorate the memory of a beloved priest, Rev. Dr. Charles O'Regan, a Roman Catholic priest who died in the line of duty. He was shipwrecked while visiting his parishioners at Rose Blanche October 1901. Fr. O'Regan was only 29 years old. He was returning to his headquarters in Codroy Valley. He had been six years in this Mission. In the 1900's Sandy Ryan and his wife opened the first "tourist operation" in O'Regans (fishing and hunting camps). These camps are still in operation today. The Codroy Valley area now has many Outfitting Camps in operation that cater to Big Game Hunters that come here from different parts of Canada & the US. You will find a beautiful new Hair Salon near the end of O'Regans Rd called Hair It Is, owned by Wendy, ph for app 709-341-7068. If you are looking for the local swimming hole - there is a lovely place in O'Regans known as Ryan's Brook... although you have to walk up the brook a little ways to the falls... it's well worth it!

Traveling back on Route 406 you will pass through the community of Great Codroy- (originally known as "Downey's" from families that settled there in the late 1800 by this name) earliest settlers were the Micmac hunters who lived on the banks of the river for the first half of the 1700's. Then came the Scottish and Irish. Businesses in this area include Gillis Bros. General Store, (this building/ business has been here since the 1950's & operated by the Gillis family). Tony keeps the shelves stocked with a large variety of groceries, Movies, Beer, you can also pick up your Souvenir t-shirts, hats, postcards, etc. Fresh Daily, Look for Eileen's, Homemade White & Raisin Bread! We say they supply the area with everything "from a baby fart to a clap of thunder!!" Visit the new Tangles Salon to have your hair needs attended to by Cynthia. Continue on to Millville you will find a Blooming business at Valley Nursery, drop by, "Smell the Roses" & say hi to the owners Gabbie & Dom! Millville, which was founded in 1893 when Alexander Gale moved inland from North Cove to establish a carding mill near Grand Daddy's Brook and later two other mills. The mills were producing "Harris Type Tweed" from the wool of local sheep. Gale's mill closed in 1975. The Old Carding Mill, no longer open, located next to E.W. Gale **Store** (Edwin & his wife Gerardine. the owners, have followed in his father Wallace's footsteps in the operation of this business) offers a wide variety from Groceries to Musical Instruments and a Gas Station. Directly across the road from the store you will find the local swimming hole Grand Daddy's **Swimming Hole**. **Point Rosie** is also in the Community of Millville....the site of a possible Viking settelement that has made Global News lately! The best way to get out to the Point is by following the shoreline starting at the Grand Codroy Provincial Park

Woodville was settled by fishermen of French and English origin. Following the summer fishery, people returned to England and France for the winter, however,

some people were left behind to look after the equipment and supplies for the next season. Those who remained behind moved inland towards the wooded area for shelter during the winter. Codroy was originally formed on Codroy Island, which was the site of the first bakery in Newfoundland, and is located off the coast of Cape Anguille. French fisherman first settled on the island and then moved to the main land portion of Codroy, because of its good harbors and its proximity to the rich fishing grounds of Cape Ray. Cape Anguille is situated at the end of the Anguille Mountains, which is how it got its name. In 1905, because of a disaster that occurred off the coast of Cape Anguille, a lighthouse was erected & it is still in operation today. The first Light keeper came from Quebec in 1907 and his name was Mr. Alfred Patry. The Holy Trinity **Anglican Church** is now a Historic site. It was built in 1913 with the assistance of the community who donated free labor and material. The large wooden structure stands as a beautiful landmark as it was always used by the fishermen to locate their fishing grounds. (see listing for Sunday Service times). The first visit by a Missionary of any faith to the area did not occur until 1835.

Continued on Page 4

Codroy Valley Birding Hotspots

GPS Coordinates & Bird Lists
(All kilometers are from the Wetlands Building)

Birding by Season offers guided single & multi day tours for small groups in Southwestern Newfoundland. Contact Janice at info@birdingbyseason.com The Centre has information and displays on the Wetlands including local information on the Codroy Valley Area. The Grand Codroy Estuary is a Wetlands of International Importance under the Ramsar Convention. An Important Bird Area with high concentrations and a large variety of waterfowl species over 925 hectares. The Codroy Valley is a birder's paradise and tops the list for rare and unusual birds. See species here that are uncommon in or absent from the rest of the province.

Facebook Page: Codroy Valley – Valley of the Birds Wetland Interpretation Centre: 955-2115

(A) Cape Anguille Lighthouse

Route 406, 17.1 km, N 47°54.024, W 059°24.682 Birds found in this area: Gulls*, Killdeer, Great Blue Heron, Common Loon, Northern Gannet, Savannah Sparrow, Fox Sparrow, Swamp Sparrow, Double-crested Cormorant, Greater Cormorant

B) Brooms Brook (Also known as Warbler Alley)

Route 406, 3.5 km, N 47°51.387, W 059°38.031
Birds found in this area: Warblers (Blackburnian, Blackpoll, Yellow-rumped, Northern Parula, Black and White, Cape May, Black-throated Green, Magnolia, Mourning, Northern Waterthrush, American Redstart) Purple Finch, Tree-Swallow, Dark-eyed Junco, White-throated Sparrow, Savannah Sparrow, Belted Kingfisher, Golden-crowned Kinglet, Yellow-bellied Flycatcher, Black-capped & Boreal Chickadee

) Searston Beach, Codroy Valley Provincial Park

Route 407, 8 km, N 47°50.073, W 059°20.239

Birds found in this area: Spotted Sandpiper, Piping Plover, Ruddy Turnstone, Greater Yellow Legs, Osprey, Great Blue Heron, Common Loon, Common Tern, Gulls*, Semipalmated Plover, Red-breasted and Common Mergansers

D) Loch Lomond Pond

Route 407, 4.9 km, N 47°48.236, W 059°15.731

Birds found in this area: Bank, Tree, & Barn Swallows, Ducks*, Common Merganser, American Bittern, Pied-bill Grebe, Cedar Waxwings

E) Ryan's Brook

Route 406, 3.3 km, N 47°51.537, W 059°13.727

Birds found in this area: Hairy Woodpecker, Savannah Sparrow, Blue Jay, Common Grackle, Purple Finch, Yellow Warbler, Black Capped Chickadees, Cedar Waxwing, Common Merganser

F) Wetlands Trail

Route 406, 1.2 km N 47°50.620 (start of first part), W 59°14.922 N 47°50.521 (Start of second part), W 059°14.359

Birds found in this area: Ducks*, Black Capped Chickadee, Savannah Sparrow, American Starling, Common Grackle, Cedar Waxwing, White-throated Sparrow, Yellow-rumped Warbler, Yellow Warbler, Magnolia Warbler, Black-throated Green Warbler

G) Norwest Cove

Route 407 Off St. Andrews Airstrip Road, 19.5 km N 47°46.354, W 059°19.326

Birds found in this area: Bank Swallows, Gulls*, Guillemot, Greater Cormorant, Double-Crested Cormorant, American Woodcock near the airstrip

H) Grand Codroy RV Camping

Route 406, 4.2 km

N 47°50.012 (Entrance), N 47°50.207 (beginning of trail in park), W 059°12.272, W 059°12.188

Birds found in this area: Ducks*,Common Merganser, Song Sparrow, White-throated Sparrow, American Redstart, Yellow-rumped Warbler, Black-capped and Boreal Chickadees

l) Starlite Trail

Route 407, 10 km, N 47°46.929 (start), W 059°13.946

Birds found in this area: Warblers (Blackburnian, Yellow, Magnolia, Black and White, Blackpoll, Black-throated Green, American Redstart) Bald Eagle, Rose Breasted Grosbeak, Northern Goshawk, Chimney Swift, Downy Woodpecker, Veery, Swainson's Thrush, White-throated Sparrow

J) Little River Gut, St. Andrews

Route 407, 16.2 km, N 47°45.998, W 059°18.772 Birds found in this area: Bank Swallows, Gulls*, Ducks*, Greater Yellow Legs, Great Blue Heron, Common Merganser, Savannah Sparrow, Song Sparrow

K) Widgeons Pond

Route 406 (Turn off on dirt road by Cormier Country Ltd.), 1 km, N 47°50.615, W 059°14.242

Birds found in this area: Ducks*, American Goldfinch, Savannah Sparrow, Song Sparrow

Noteable

- * Gulls commonly seen at all these sites are. Great Black-backed, Herring, Ring-bill
- Ducks which might be seen at any of these sites are: American Wigeon, American Black, Green-winged Teal, Mallard, Ring-necked, Pintall, Shoveler

The Ruby throated humming bird is common in areas where bird feeders are provided.

Campground is celebrating its 53rd Anniversary & 23 Years under the ownership of Dennis & Alice! Also - This is the 3rd year that we are happy to

have our son, Jason working with us!

Welcome to the Codroy Valley & Area

.....

This publication made available to you by Grand Codroy RV/Tent Camping Park, Owned & Operated by Dennis & Alice Downey-Keeping When visiting the business mentioned in this publication please pass on that you found their info in this Guide!

The Codroy Valley is known for its fertile soil; magnificent Wetlands area, which is in sharp contrast to the rugged terrain of much of the Southwest Coast: its excellent weather conditions; and also for its rich fishing grounds off this coast. Surrounded by the Anguille Mountains to the northwest, the Long Range Mountains to the southeast, and the Gulf of St. Lawrence to the southwest, the Codroy Valley is located on the southwest coast of Newfoundland. Running through the Valley and emptying into the gulf are two main rivers, the Grand Codroy and the Little Codrov.

The Codroy Valley covers a 100 square kilometer area and has a population of about 1700 people. It is part of the Western Region of Newfoundland, a region that stretches from Port Aux Basques on the southwest coast to the top of the Northern Peninsula and the southeast tip of Labrador. (Red Bay, Mary's Harbor). The earliest nomadic settlers in the first half of the 1700's were Micmac hunters who lived on the banks of the river during the summer months and moved inland in the winter. The first permanent European settlers came from England and were members of the Gale family, arriving in the area

by the 1790's. They were followed by the Acadians from Eastern Canada. The Scottish settlers from Cape Breton, unhappy with the Nova Scotia Governments and the proposed tax on large land grants, arrived in 1825. Gaelic was spoken by many until the mid 1900's. Grand Codroy RV/tent Camping PARK HISTORY

The Valley is made up of fifteen smaller communities. These communities include: Benoits Siding, Doyles, Great Codroy, Loch Lomond, Millville, O'Regans, Searston, South Branch, Coal Brook, St. Andrews, Tompkins, Woodville, Cape Anguille, Codroy, and Upper Ferry.

Historique du parc

Originalement, une portion de la propriete actuelle, soit environ dix acres, apparentenait a` des residents locaux; la famille Downey. En 1965, au moment ou' cette famille possedait un chalet sur le site, elle recoit la visite de l'honorable W.J. Keough, qui discuta avec eux de la possibilite' d'etablir un parc provincial sur ce site. Bert Downey demanda a` M. Keough dans combien de temps la vallee de Codroy pouvait esperer la

realisation de ce projet. Celui-ci repondit que le seul obstacle etait leur propriete. M. Downey offrit alors de donner 10 acres de sa propriete au gouvernement de Terre-Neuve pour la somme nominale de 1.00\$ afin d'y amenager ce parc provincial. Cette offre fut acceptee et le 30 mars 1966, les documents officiels furent signes.

Le parc provincial a continue d'etre developpe et agrandit jusqu'au printemps 1997, date a`

laquelle le gouvernement provincial decida de privatiser plusieurs parcs provinciaux.

C'est a ce moment, compte tenu des circonstances exceptionnelles qui avaient entoure l'origine de ce parc qu'une entente fut convenue entre le gouvernement et la famille Downey pour que celle-ci ait l'opportunite de participer au processus de privatisation.

L'histoire de ce parc continue aujourd'hui avec beaucoup de fierte puisqu'il est maintenant opere par les familles Downey et Keeping qui ont en tete le meme desir: "Servir les gens et proteger la nature."

Een deel van deze landerijen, ongeveer 4 hectare was oorspronkelijk in het bezit van plaatselijke bewoners: de familie Downey. In 1965, toén de familie een huisje op dit landgoed had kregen zij bezoek van M. H. A. Hon. W.J. Keough en tijdens het gesprek kwam het onder-

Codroy Vallei zo'n faciliteit tegemoet kon zien. De Heer Keough's antwoord was dat grond het

problem was, Bert Downey bood de 4 hectare van zijn eigendom aan het gouvernement van Newfoundland aan voor de prijs van 1 dollar om te worden ontwikkeld en te worden behouden als provinciaal park. Dit aanbod werd geaccepteerd en op 30 maart 1966 werd de officiele overeenkomst getekend.

Vanaf dat moment werd het park ontwikkeld en uitgebreid tot het voorjaar van 1997 toen, door een besluit van het gouvernement van Newfoundland om de Provinciale parken te privatiseren, dit park in andere handen overging.

Toen werd een overeenkomst gesloten met Bert Downey en zijn familie waardoor, vanwege de omstandigheden bij het ontstaan van het park, hem en zijn familie de gelegenheid werd geboden mee te doen met het privatiseringsporoces.

De rest is geschiedenis en dit park wordt nu met grote trots beheerd door de families Downey en Keeping met het doel mensen te dienen en de natuur te beschermen.

Geschiedenis van het Park

werp "Provinciaal Park" ter sparake. Bert Downey vroeg binnen welke termijn de

Geschichte des Parks

Etwa 10 acre (ca40500qm) waren schon fruher im Besitz der ortsansaessigen Familie Downey, die hier ein Wochenendhaus unterhielt.

Waehrend eines Besuches des M.H.A. Hon. W. J. Keough in 1965 sprach man auch uber die Einrichtung von Provincial Parks und Bert Downey wollte wissen, wann Codrey Valley mit einer Einrichtung wuerde rechnen koennen.

Mr. Keoughs Antwort war: das Problem ist das Land. Daraufhin bot Mr. Downey an, ein Stueck Land von 10 acte zum Preis von \$1.00 unter der Bedingung abzugeben, darauf den Park eizurichten und zu unterhalten. Das Angelbot wurde angenommen und am 30.

Maerz 1966 wurden die vertraege unterzeichnet. Seither ist der Park immer groesser

Im Fruehjahr 1997 beschloss die Regierung, eine Reihe von Parks zu privatisieren und der Park bekam einen neuen Eigentuemer.

Mit Mr. Downey und der Familie wurde vereinbart, dass ihnen auf Grund der besonderen Umstaende, welche damals zur Einrichtungs des Parks gefuhrt hatten, ein Vorkaufsrecht bei der Privatisierung eingeraeumt werden wuerde.

Der Res ist Geschichte und der Park wird seitdem mit grossem Stolz von den Familien Downey und Keeping ge fuehrt mit dem Ziel: "Zum Wohl der Menschen und zum Schutz der

A Newfoundland Welcome

Our door is open, please come in And sit and have a chat. We'll spin some yarns and have a laugh And a cuffer "bout dis "n" dat. I'll break out the lassie buns And we'll have a cup of tea. Make yourself feel at home And ask question, Please feel free. We're so glad you paid a visit To our Island and our home. Now you are no longer strangers And we'll miss you when you're gone. Please tell your friends to visit When ever they come this way, Our door is always open And we'll sure enjoy their stay



Post a pic of yourself holding this Guide by a hometown sign & post it to our Facebook Page & you will be entered to win a prize at the end of 2019 camping season. We look forward to seeing how far this Guide travels!!

A 10-acre portion of the property was originally owned by local residents; the Downey Family. In 1965 at which time the family had a cottage on this property, they were visited by the M.H.A. Hon. W.J. Keough, and the subject of a Provincial Park in the area arose. Bert Downey inquired as to how soon the Codroy Valley could expect to see such a facility. Mr. Keough's answer was that land was the problem. Mr. Downey then

offered to donate to the Newfoundland Government 10 acres of this property for the price of \$1.00 to be developed and maintained as a Provincial Park. This offer was accepted and on March 30, 1966 the official agreements were signed.

Since that time this park was developed and expanded up until the spring of 1997 when, as a result of a decision made by the Newfoundland Government to privatize a number of Provincial Parks, as well as this Park, changed hands. At this time, an agreement was made with Mr. Downey and his family that due to circumstances surrounding the origin of this park, he and his family would be given the opportunity to enter the privatization Process.

The rest is history and this park is now being operated with great pride by Dennis & Alice (Downey) Keeping with an aim in mind "To Serve People and Protect Nature".

Every day is Blessed with loving memories of Bert & Jean Downey - since it was their love of the Beautiful Codroy Valley that made it all possible.

When you visit be sure to stroll on our 'Inspirational Walking Trail'



tripadvisor

Review us on TripAdvisor!

Just visit tripadvisor.ca/reviewit and look for:

Grand Codroy RV/tent Camping Park Doyles, Codroy Valley, NL Ca

Thank you. We hope to see you again soon!

While visiting our campground watch for our frequent visitors from Codroy Valley Kennels Inc, local breeders of Newfoundland Dogs. Those Gentle Giants, especially Archie, like to take a swim in the river & dry off with a stroll around the campground.....have your cameras ready!

ice: 709-695-2149 **I:** 709-695-2175

